10 | Sunday, March 5, 2017 | Knoxville News Sentinel

Your recreation destination guide!



Between the Smoky Mountains, the Tennessee River, and East Tennessee's famous green hills and landscape, Knoxville is an ideal setting for

This parks map is designed to help you find the most conve-

opportunities perfect for you and your family. Explore 2,000 acres of

park space and 100 miles of greenways and trails to find your favorite park


A wide array of Parks and

including downloadable forms, directions to facilities, printable maps, program and league listings, greenway lap

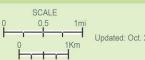
calculators, and so much more-are available at www.knoxvilletn.gov/recreation

To contact the City of Knoxville, please call 311.

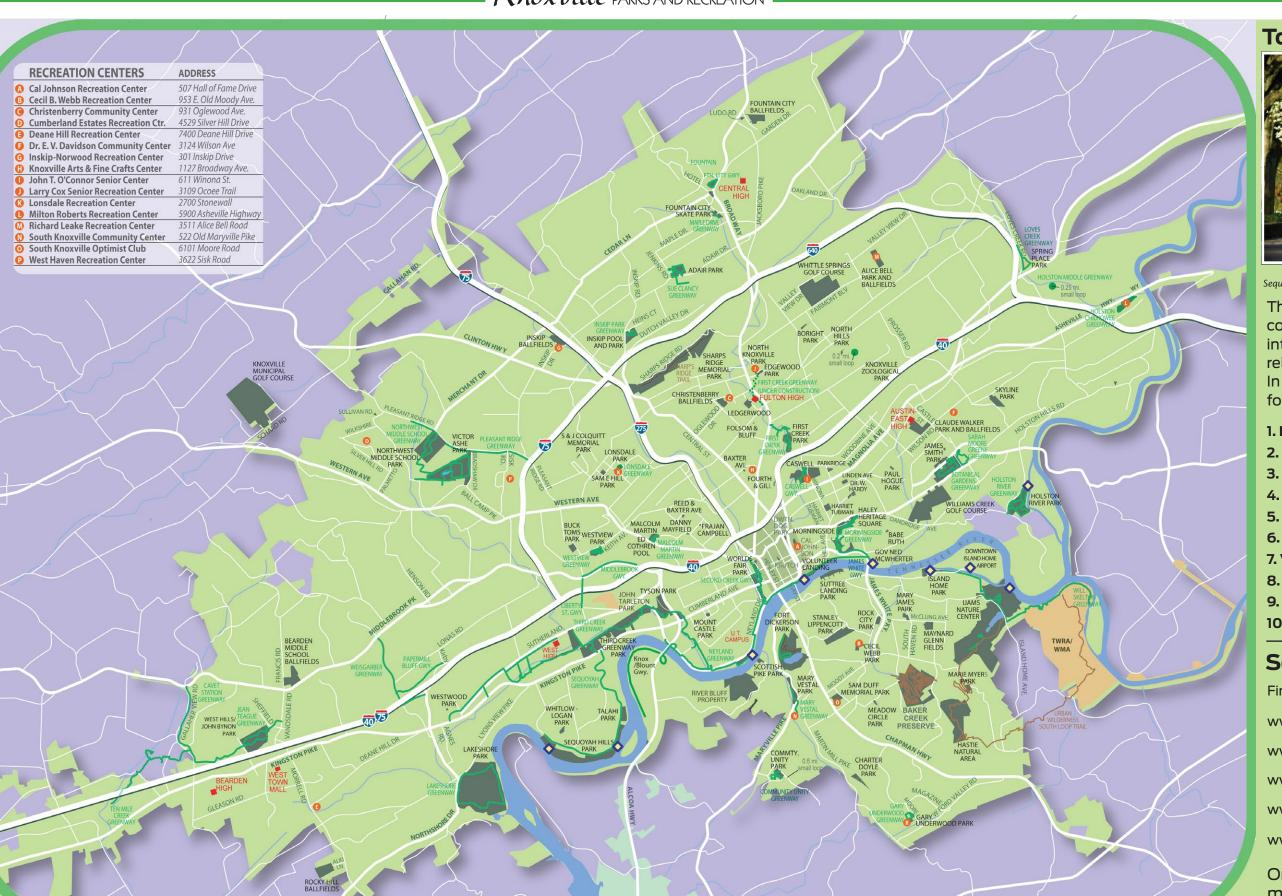
## MAP LEGEND











## **Touring the Trees**



Sequoyah Greenway is excellent for viewing dogwood trees in the spring.

The City of Knoxville Tree Board has compiled a list of top 10 parks for viewing interesting trees in Knoxville and will soon release a brochure with more information. In the meantime, here's a peek at the list for most interesting trees:

- 1. IJAMS NATURE CENTER
- 2. KNOXVILLE BOTANICAL GARDENS
- 3. UNIVERSITY OF TENNESSEE GARDENS
- 4. SEQUOYAH HILLS PARK
- **5. HOLSTON RIVER PARK**
- **6. FOUNTAIN CITY PARK**
- 7. VICTOR ASHE PARK
- 8. MORNINGSIDE PARK
- 9. LAKESHORE PARK
- **10. FORT DICKERSON PARK**

## Social media

Find Knoxville Parks and Recreation online:

www.knoxvilletn.gov/recreation

www.facebook.com/knoxvillerecreation 4

www.twitter.com/knoxvilleparks

www.youtube.com/knoxvilleparksandrec

www.instagram.com/knoxvillerecreation

Online reservations and registrations may be made on the City website at www.knoxvilletn.gov/recreation.