	File #	1-D-20-VA			
CITY OF KNOXVILLE BOARD OF ZONING APPEALS APPLICATION					
APPLICANT INFORMATION	APPLICANT IS:	THIS PROPOSAL PERTAI	NS TO:		
Name Rebecca Montgomery	Owner 🗸	New Structure			
Street Address 3848 Taliluna Ave	Contractor	Modification of Existing Structure	7		
City, State, Zip Knoxville, TN 37919	Tenant \square	Off Street Parking			
Phone Number 865-680-7014	Other 🔲	Signage			
Email bmontgomery@chcu.com wendy grobinson	@bellsouth."	Other			
	A REQUEST FOR	MALAN AND THE REST	37 - 3		
Zoning Variance (Building Permit Denied)	Extension	on of Non-Conforming Use/or Structu	ıre		
Appeal of Administrative Official's Decision		erpretation			
	TY INFORMATIO	N			
Street Address 3848 Taliluna Ave					
City, State, Zip Knoxville, TN 37919					
Parcel # (see KGIS.org) 122 A F 005					
Zoning District (see KGIS.org) R-1	CE REQUIREMENT				
City of Knoxville Zoning Ordinance Article 7, Section 2 The City of Knoxville Board of Zoning Appeals shall have the power and a and under the restrictions set out in this section. The purpose of the variance is to modify the strict application of the spe shallow or steep lots, or other exceptional physical conditions, whereby which would deprive an owner of the reasonable use of his land. The var preventing an owner from using his property as the zoning ordinance into the control of the second of t	cific requirements of the such strict application riance shall be used on tended.	his ordinance in the case of exceptionally irro would result in practical difficulty or unnece ly where necessary to overcome some obsta	egular, narrow,		
	TION OF APPEA				
Describe your project and why you need variances. Proposed residential addition (garage space). \ft.	/ariance reque	st is for the side setback from	8 ft to 4.63		
Describe hardship conditions that apply to this variance.					
Hardship includes building constraints due to 1) topography (lot steepness precludes new con 2) lot size and shape (lot is extremely narrow)	nstruction of the	garage in the rear of the hou	se)		
APPLICAN'	T AUTHORIZATIO	ON	- 22 77 77		
I hereby certify that I am the authorized applicant, represe					

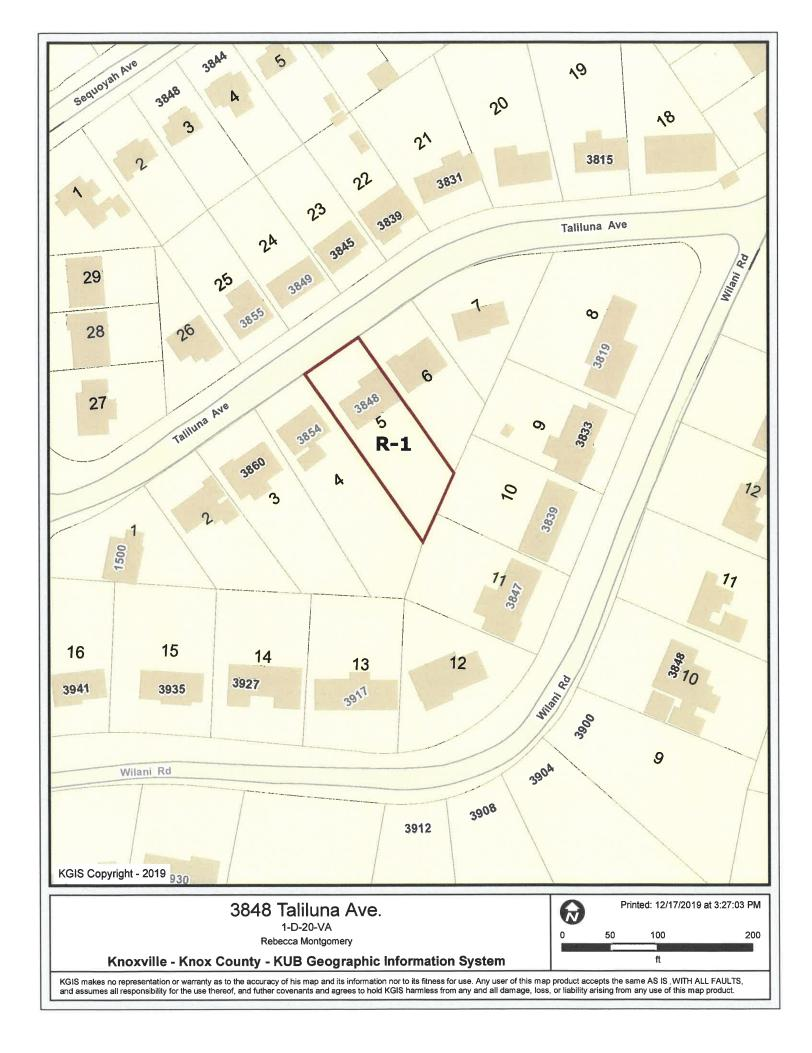
APPLICANT'S SIGNATURE 21:4 25. For the Owner DATE 12/16/2019

(Engineer)

in this request and that all owners have been notified of this request in writing.

File	#1	٦-	-20	_\/∆	
CIIE.	## 1		-z.u	- v /-	l l

	File #1-D-20-VA			
CITY OF KNOXVILLE BOARD OF ZONING APPEALS APPLICATION				
****	··OFFICE USE ONLY·····			
Is a plat required? Yes No	Small Lot of record? ✓			
VARIANCE F	REQUEST(S) WITH ORDINANCE CITATION(S):			
	ide setback on a substandard lot from 7' to 4.63' on the west side sidence in an R-1 zone. (Article V, Section 6.D.6)			
Date Filed 12/16/19 Council District 2	PROJECT INFORMATION Fee Amount \$250 BZA Meeting Date 01/16/20			
PLANS REVIEWER J Van Horn	DATE 12/16/19			








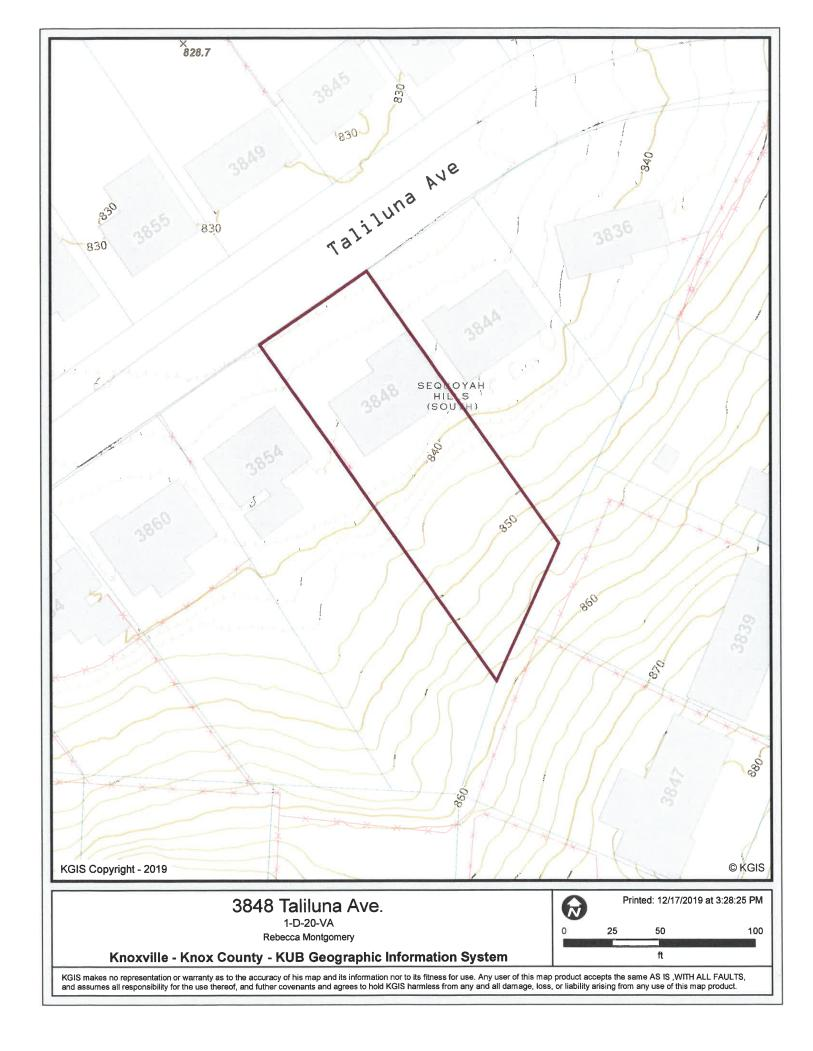
3848 Taliluna Ave.

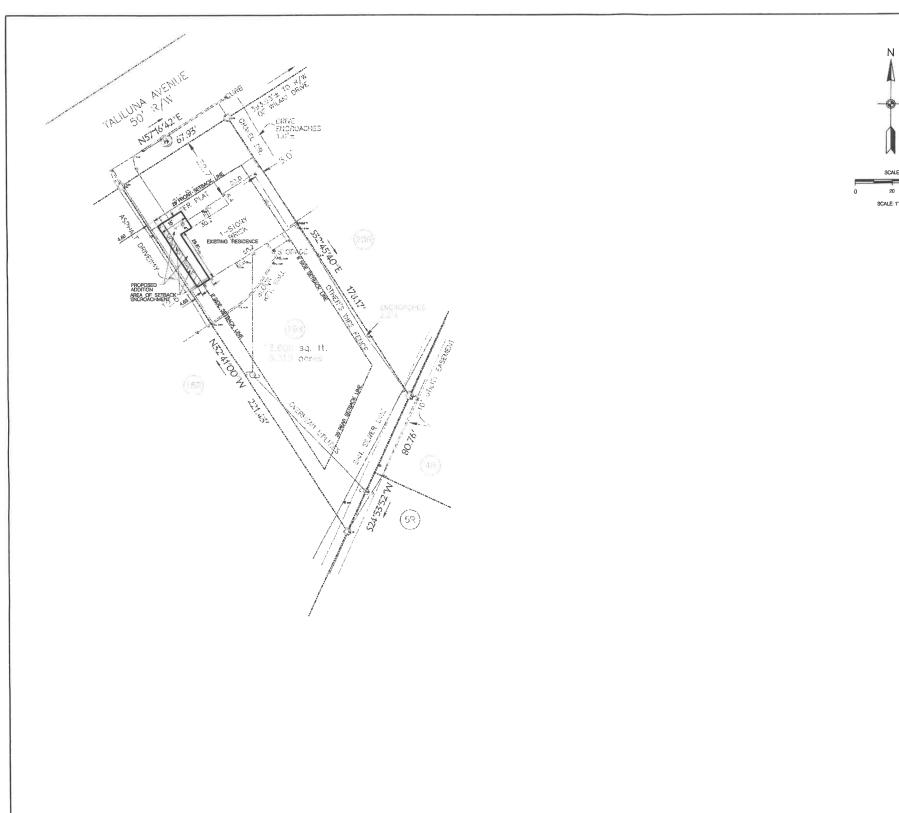
1-D-20-VA Rebecca Montgomery

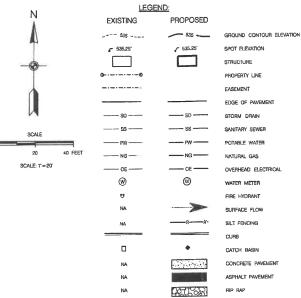
Knoxville - Knox County - KUB Geographic Information System



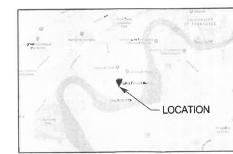
KGIS makes no representation or warranty as to the accuracy of his map and its information nor to its fitness for use. Any user of this map product accepts the same AS IS ,WITH ALL FAULTS, and assumes all responsibility for the use thereof, and futher covenants and agrees to hold KGIS harmless from any and all damage, loss, or liability arising from any use of this map product.







PROPERTY INFORMATION ADDRESS: 3848 TALILUNA, KNOXVILLE, TN PARCEL: 122 A F 005 WARD: 24 BLOCK: 24867 ZONING: R-1 SETBACKS: FRONT 25', SIDE 8', REAR: 25'



LOCATION MAP - NOT TO SCALE

WILL ROBINSON & ASSOCIATES



An Addition to:
The Blamey Residence

REVISIONS:

DRAWN: WNR
CHECKED: WNR
DATE: 12-16-2019
FILE NAME:
PROJECT NO:

C1.1 SITE PLAN DRAWING

1-0-20-VA